
Costa Rica From Above: A Photographer's Perspective



Costa Rica from Above by Yuliia Pozniak

★ ★ ★ ★ 4.6 out of 5
 Language : English
 File size : 214000 KB
 Lending : Enabled
 Print length : 300 pages



Costa Rica is a country of stunning beauty, with lush rainforests, pristine beaches, and towering mountains. It's a place that's perfect for exploring by land, but it's also worth taking the time to see it from above.

Aerial photography provides a unique perspective on Costa Rica's varied landscapes. From the air, you can see the intricate patterns of the rainforest canopy, the white-sand beaches that fringe the coast, and the towering peaks of the Talamanca Mountains.

Yuliia Pozniak is an aerial photographer who has captured some of the most breathtaking images of Costa Rica from above. Her work has been featured in National Geographic, The New York Times, and other major publications.

In this article, we'll take a look at some of Pozniak's most iconic photographs of Costa Rica, and we'll talk about the techniques she uses to

capture her stunning images.

The Rainforest Canopy


The rainforest canopy is one of the most iconic features of Costa Rica. It's a lush, verdant world that's home to a vast array of plants and animals.

Pozniak's aerial photographs of the rainforest canopy are breathtaking. She captures the intricate patterns of the leaves and branches, and she reveals the hidden world that exists within the canopy.



The Beaches

Costa Rica's beaches are another major attraction. The country's coastline is fringed with white-sand beaches that are perfect for swimming, sunbathing, and surfing. Pozniak's aerial photographs of Costa Rica's beaches are simply stunning. She captures the turquoise waters of the Caribbean Sea, the white-sand beaches, and the lush vegetation that lines the coast.




Aerial view of a beach in Costa Rica.

The Mountains

Costa Rica is also home to a number of towering mountains. The Talamanca Mountains are the highest in the country, and they offer stunning views of the surrounding landscape.

Pozniak's aerial photographs of the Talamanca Mountains are aweinspiring. She captures the sheer size and beauty of these mountains, and she reveals the hidden valleys and waterfalls that can only be seen from above.



Techniques

Pozniak uses a variety of techniques to capture her stunning aerial photographs of Costa Rica. She often uses a helicopter to get a bird's-eye view of the landscape, and she also uses drones to capture images from unique angles.


Pozniak also uses a variety of post-processing techniques to enhance her images. She adjusts the colors, contrast, and sharpness to create images that are both beautiful and informative.

Yuliia Pozniak's aerial photographs of Costa Rica are a true work of art. They capture the beauty and diversity of this amazing country, and they offer a unique perspective on its landscapes. If you're planning a trip to Costa Rica, be sure to take some time to see the country from above. It's an experience that you'll never forget.




Costa Rica from Above by Yuliia Pozniak ★ ★ ★ ★ ▲ 4.6 out of 5
Language : English
File size : 214000 KB
Lending : Enabled
Print length : 300 pages





Barn Find Road Trip: Unearthing Hidden Automotive Treasures

In the realm of automotive enthusiasts, there exists an almost mythical allure to the concept of barn finds - classic or unique cars that have been left...



ELLIOT BEIER

Workbook for Bessel van der Kolk's "The Body Keeps the Score": A Comprehensive Guide to Healing Trauma through Mind-Body Integration

Trauma is a pervasive issue that affects millions of people worldwide. Bessel van der Kolk's groundbreaking book, "The Body Keeps the Score," has revolutionized our...